

CURRENT SNAPSHOT

SEPTEMBER 2019

COMMUNITY IDENTITY



2017 ACS



KIRKSVILLE

2010 17.510

2017 17,519

COUNTY ADAIR

2010 26,607 -4.4%

2017 25,437

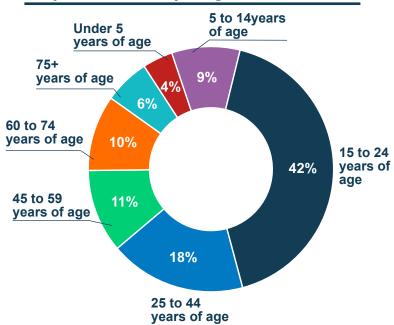
MISSOURI

2010 5,988,927



2017 6,075,300

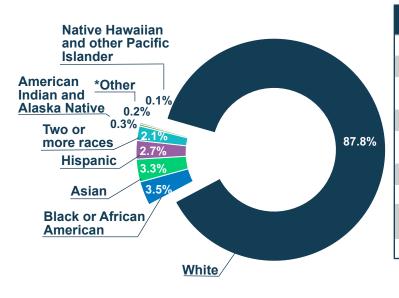
Population by Age 2017 ACS



Diversity 2017 ACS

ETHNICITY RACE

HIGHER EDUCATION



	TRUMAN	A.T. STILL	KATC	MACC
American Indian	0%	1%	0%	0%
Asian	3%	14%	0%	2%
Black or African American	4%	7%	6%	5%
Hispanic/Latino	3%	9%	3%	1%
Native Hawaiian or other Pacific Islander	0%	0%	0%	0%
White	78%	56%	88%	86%
Two or more races	4%	5%	0%	3%
Race/ethnicity unknown	1%	6%	3%	2%
Non-resident alien	7%	3%	0%	0%

Source: 2018-19 National Center for Education Statistics

FOREIGN BORN 5.3%** **OF POPULATION**

ASIA

AFRICA 27.6%

EUROPE 9.6% LATIN AMERICA

OCEANIA

NORTHERN AMERICA



ACS = American Community Survey

COMMUNITY IDENTITY

Festivals & Events

Phi Mu Alpha Jazz Fest Vincent Price Film Festival Red Barn Arts & Crafts Festival

Midwest Antique Fest

Great Lakes Conference Track Event

Red, White and Blue Festival

Red Rock Threshers Tractor Ride

Round Barn Blues

Young Farmers Tractor Pull Missouri Livestock Symposium

NEMO Fair

Summer on the Square

Sally Mountain Bluegrass Festival

Kirksville Art Walk

Community Roots Festival BBQ for Books

St. i. i. seeks

Christmas on the Square

Parks, Trails, & Amenities

8

MUNICIPAL PARKS

AND

HAZELCREEK LAKE

3.2 MILES NORTH OF KIRKSVILLE

THOUSAND HILLS STATE PARK

FOREST LAKE IS A 573 ACRE LAKE



Arts & Culture

Kirksville Arts Association

Curtain Call Theatre Company

TSU Kohlenberg Lyceum Series

Del & Norman Robison Planetarium and Multimedia Theater

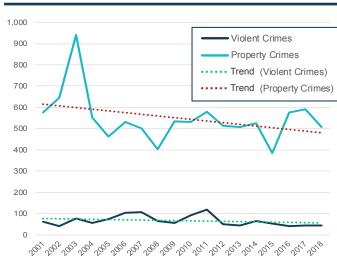
Ruth Town Museum



Museum of Osteopathic Medicine

Truman State University Performances

Public Safety - Crime



Source: Missouri State Highway Patrol



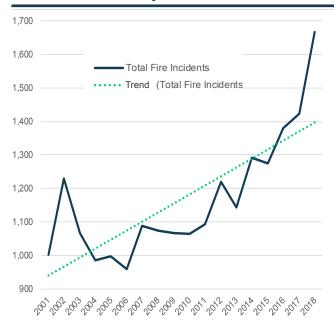
DAYTIME POPULATION = 20,873

19.9%

in population due to commuting workers.

Source: proximityone.com, census 2010

Public Safety - Fire





*Other includes special incident, overpressure rupture, explosion, and overheat

NEIGHBORHOODS & HOUSING

Housing Data 2017 ACS



7,705
TOTAL HOUSING UNITS

6,556
OCCUPIED HOUSING UNITS

45.4%
OWNER
OCCUPIED

54.6%
RENTER OCCUPIED

14.9% (1,149 UNITS) VACANT 0.9
HOMEOWNER VACANCY RATE

6.5
RENTAL
VACANCY
RATE

TYPE OF PROPERTIES

56% SINGLE FAMILY

9%
DUPLEX



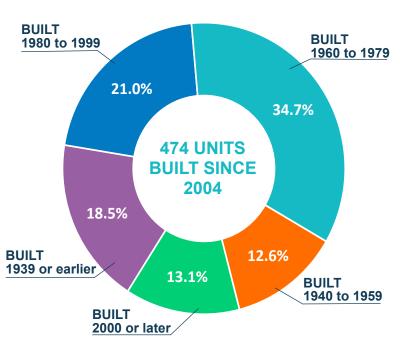
6%
MOBILE HOME







Age of Housing Stock 2017 ACS



66% OF THE HOUSING STOCK IS
40+ YEARS OLD

Average Rent

2017 ACS

\$606 KIRKSVILLE

\$784 MISSOURI

\$982 UNITED STATES

Historic Designations

NATIONAL REGISTER	1 – Courthouse Square Historic District 13 properties	
LOCAL HISTORIC LANDMARKS	10 properties	

Source: Missouri Department of Natural Resources

ECONOMY

Employment Sectors

2017 ACS

Major Employers 2017 ACS

ADAIR FOODS (KRAFT-HEINZ) **EDUCATIONAL** 23.5% 900 EMPLOYEES **SERVICES** TRUMAN STATE UNIVERSITY **HEALTH CARE** 759 EMPLOYEES 15.7% & SOCIAL ASSISTANCE A.T. STILL UNIVERSITY 703 EMPLOYEES **ACCOMMODATION** 11.7% KIRKSVILLE R-3 SCHOOL DISTRICT & FOOD SERVICES 453 EMPLOYEES **NERMC** 11.3% **RETAIL TRADE** 438 EMPLOYEES **HY-VEE FOOD STORE** PROFESSIONAL, 326 EMPLOYEES 8.8% **SCIENTIFIC & MANAGEMENT WAL-MART** 302 EMPLOYEES 7.5% MANUFACTURING PREFERRED FAMILY HEALTHCARE 217 EMPLOYEES SODEXO 4.9% CONSTRUCTION 215 EMPLOYEES **MENARDS** 200 EMPLOYEES **PUBLIC** 3.9% **ADMINISTRATION CHARITON VALLEY ASSOCIATION** 195 EMPLOYEES FINANCE. 3.3% CITY OF KIRKSVILLE **INSURANCE &** REAL ESTATE 166 EMPLOYEES KIRKSVILLE MANOR CARE CENTER OTHER 118 EMPLOYEES **SERVICES** TWIN PINES ADULT CARE CENTER TRANSPORTATION, 103 EMPLOYEES **WAREHOUSING &** 2.4% **UTILITIES HOME DEPOT** 100 EMPLOYEES HOLLISTER, INC. **TRADE** 98 EMPLOYEES **ADAIR COUNTY** ARTS, 97 EMPLOYEES **ENTERTAINMENT & RECREATION CENVEO 60 EMPLOYEES AGRICULTURE &** MOBERLY AREA COMMUNITY COLLEGE **MINING** 56 EMPLOYEES 200 400 600 800 1.000 1.200 1.400 1.600 1.800 **COMPLETE FAMILY MEDICINE** 54 EMPLOYEES **EMPLOYEES** WIRE CO.

KIRKSVILLE HAS 21 EMPLOYERS WITH 50 OR MORE EMPLOYEES

51 EMPLOYEES

Labor Force 2017 ACS

7,228 TOTAL WORKFORCE

UNEMPLOYN	MENT RATE	PER CAPITA	A INCOME	MEDIAN HO		MEDIAN FAM	ILY INCOME
KIRKSVILLE	3.7%	KIRKSVILLE	\$17,771	KIRKSVILLE	\$27,667	KIRKSVILLE	\$60,317
ADAIR COUNTY	5.5%	ADAIR COUNTY	\$21,778	ADAIR COUNTY	\$38,750	ADAIR COUNTY	\$61,193
MISSOURI	5.8%	MISSOURI	\$28,282	MISSOURI	\$51,542	MISSOURI	\$64,776

Below Poverty Line

2017 ACS

NIKKSVILLE				
34.2%				
Under 18	22.5%			
18 - 64 years	42.1%			
65+ years	11.3%			

ADAIR COUNTY					
26.2%					
Under 18 20.7%					
18 - 64 years 31.6%					
65+ years 9.8%					

ADAID COLINTY

MISSOURI				
14.6%				
Under 18 20.0%				
18 - 64 years 14.1%				
65+ years 8.8%				

Civilian Population		
KIRKSVILLE 7,228		
ADAIR COUNTY 11,274		
MISSOURI 3,062,657		
American Factfinder 2017 ACS 5-year estimate		

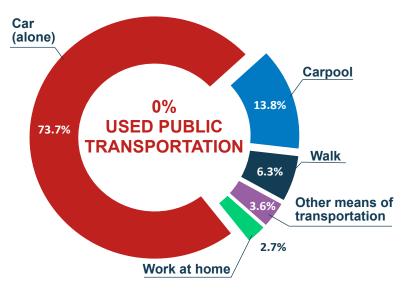
Health Care Coverage

	KIRKSVILLE	MISSOURI
With health insurance	93.0%	89.6%
No insurance	7.0%	10.4%
Population under 19 years of age without health insurance	1.5%	6.1%

Source: 2017 ACS

Commute to Work 2017 ACS

Mean travel time to work is **15.7 MINUTES** compared to national average of **26.4 MINUTES**.



ECONOMY

Schools

2018 GRADUATION RATE

KIRKSVILLE 92%

MISSOURI 89.2%

Source: Missouri Department of Elementary and Secondary Education

3 PRIVATE SCHOOLS

Faith Lutheran | PK-8th Mary Immaculate Elementary PK-8th Life Church | 1st-12th

R-III

Kirksville Primary | PK-2nd

Ray Miller Elementary | 3rd-5th

William Matthew Middle | 6th-8th

Kirksville Sr. High | 9th-12th

Kirksville Area Tech Center | 9th-12th

+ adults

Source: 2018-2019, National Center for Education Statistics

Education

2017 ACS

KIRKSVILLE COUNTY 2018 2018

Percent of population
25 and over
HIGH SCHOOL
GRADUATE

Percent of population
25 and over
90.5%

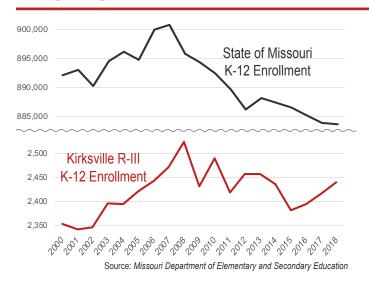
Percent of population
25 and over
SOME COLLEGE
OR ASSOCIATE'S
DEGREE

Percent of population
25 and over
SOME COLLEGE
OR ASSOCIATE'S
DEGREE

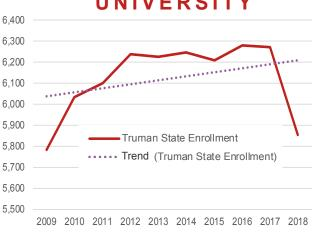
Percent of population
25 and over
AT LEAST A
BACHELOR'S
DEGREE

31.0%

Enrollment



TRUMAN STATE UNIVERSITY



Higher Education

	A.T. STILL	TRUMAN	MACC	KATC
Undergrad part-time	no undergrad	13%	49%	13%
Undergrad full-time	no undergrad	87%	51%	87%
Graduate part-time	23%	28%	no graduate	no graduate
Graduate full-time	77%	72%	no graduate	no graduate
2018 Undergrad	0	5504	203	383
2018 Graduate	889	349	0	0

TRUMAN STATE UNIVERSITY

Degree types:

7 Graduate programs

1 Graduate Certificate in Data Science

132 undergraduate degrees

A.T. STILL UNIVERSITY Degree types:

Graduate

4-year medical programs and master's degree in biomedical sciences

Missouri School of Dentistry & Oral health added in 2013

KIRKSVILLE AREA TECHNICAL CENTER

Degree types:

Certificates, less than Associate's

MOBERLY AREA COMMUNITY COLLEGE

Degree types:

Certificates, less than Associate's Associate's

ECONOMY

Natural Resources

12,000
ACRES OF
CONSERVATION
AREA

Areas for hunting, fishing, bird watching, camping, boating, biking, and hiking.

Spur Pond fishing opportunities Thousand Hills State Park/ Forest Lake Hazel Creek Lake

#1 Whitetail Deer Town in America

Tree City USA for 20 years

Agritourism

Jacobs Vineyard and Winery

Kiwanis Farmer's Market

Lost Branch Blueberry Farm

Country Connetions

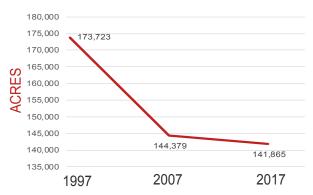
West Winery at Jackson Stables

Kirksville has year-round hunting & fishing – Outdoor Life

Agriculture in Adair County

Source: 2017, National Agriculture Statistics Service

CROPLAND



Finances

2019 Budget \$ 45.9 million General Fund Sources:

Sales & use 47% of revenues
Franchise & Public Utility
Property Tax 15% of revenues
Other** 10% of revenues
Lodging 3% of revenues
Cigarette 1% of revenues

**other includes: PILOTs, business surtax, and financial institution tax.

Investment in the Future

	
1-CENT	General sales tax is unrestricted
1/2-CENT	Parks and Recreation
1/2-CENT	Transportation
1/2-CENT	Economic Development
1/4-CENT	Capital Improvement Sales Tax

CROP & ANIMAL SALES

\$40,000,000 -			
\$35,000,000 -	Crop Sales Animal Sales	\$33,413,000	\$34,502,000
\$30,000,000 -			
\$25,000,000 \$	22,095,000		
\$20,000,000 -		\$15,371,000	\$18,310,000
\$15,000,000 —	\$11,518,000		
\$10,000,000	1997	2007	2017

Revenue from Tourism

EVENT	ATTENDEES	REVENUE
Red Barn Arts & Crafts Festival	9,000	\$495,000
Midwest Antique Fest	4,000	\$396,000
Red, White and Blue Festival	2,000	\$173,000
Missouri Livestock Symposium	1,500	\$148,500
Young Farmers Tractor Pull	1,000	\$99,000
Great Lakes Conference Track Event	500	\$99,000
Red Rock Threshers Tractor Ride	300	\$89,100
Round Barn Blues	300	\$29,700
Phi Mu Alpha Jazz Fest	200	\$19,800
Vincent Price Film Festival	150	\$14,850

Bond Rating

A-

Moody's Investor Services

that bond issuance occurred on February 29th, 2016 from Standard & Poor's

MOBILITY & INFRASTRUCTURE

Utilities

WASTEWATER

SEWER

RESIDENTIAL. COMMERCIAL, AND INDUSTRIAL **CUSTOMERS SERVED**

6,843

OF SANITARY SEWER LINES

DOMESTIC AND INDUSTRIAL WASTEWATER COLLECTED AND TREATED

2.5 mgd

mgd = million gallons a day

WATER

6,800 customers within Kirksville



3,000 customers in **Adair CO**

> 9,800 served

Transportation

LANE MILES & HIGHWAYS



2016 TRAFFIC COUNTS:

- US Hwy 63 (6.5 miles)= 8,000 vehicles per day
- MO Hwy 6 (6 miles)= 16,000 vehicles per day
- MO Hwy 11 (5 miles)= 6,000 vehicles per day

128 STREET MILES

RAILWAY & AMTRAK

miles of

water lines



AMTRAK


Located 14 miles south in La Plata

- 1 Chicago bound daily
- 1 Kansas City bound daily

RAILWAY

Just south of Kirksville is the Burlington Northern Santa Fe (BNSF) Railroad

GREYHOUND & KIRK-TRAN





Demand-Response service Monday-Friday & Fixed route and schedule

AIRPORT

Kirksville Regional Airport - an FAA Part 139 airport

Cape Air offers 4 daily flights to and from St. Louis



Lambert Airport.

BIKE & PEDESTRIAN INFRASTRUCTURE



49.4 miles

KAMP aims to add 6.1 miles

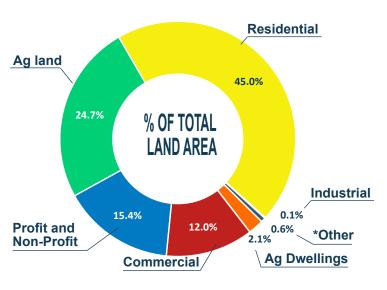
Kirksville Active Mobility Plan (KAMP) is a recently adopted long-range pedestrian and bicycle master plan.

KAMP aims to add 29 miles

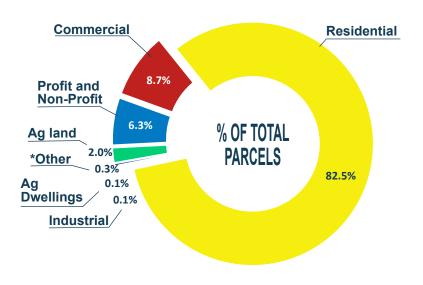


PLANNING & LAND USE

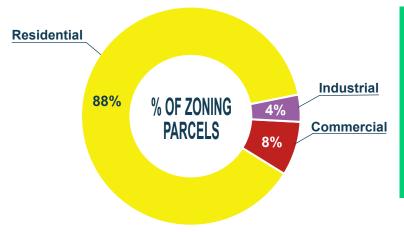
Existing Land Use



*Other is electrical and railroad



Existing Zoning



Floodplain





0.2% chance of a flood occurring in any given year (500 year floodplain)



Watersheds



Creeks

Water Quality

WATER SOURCES:

Forest Lake & **Hazel Creek Lake**

- Surface water's main contamination sources come from agriculture nutrient and pesticide runoff.
- No violations occurred in 2018.

Source: 2018 Water Quality Report; EPA

